

#### **Digital Commons @Vtext**

## Community Archives – Thomasville History Center Collection - Merrill Papers

CA/003/02/017 1978.32.0144 – 1978.32.0155

# Merrill Papers, Documents 1978.32.0144-1978.32.0155

For this and additional works see: https://vtext.valdosta.edu/xmlui/handle/10428/6956

UUID: 8DCE2FBB-6A7D-909C-4DAD-FD2931AB7A46

#### **Recommended Citation:**

Merrill Papers, Documents 1978.32.0144-1978.32-0155. *Community Archives: Thomasville History Center – Merrill Papers*. Series 2, Box 1978-32. Folder 17. Items 144-155. Valdosta State University Archives and Special Collections. <a href="https://hdl.handle.net/10428/7287">https://hdl.handle.net/10428/7287</a>

This item is from the Thomasville History Center. All rights reserved. It is part of the *Community Archives - Thomasville History Center Collection - Merrill Papers* digitized by the Valdosta State University Archives and Special Collections. If you have any questions or concerns, contact <a href="mailto:archives@valdosta.edu">archives@valdosta.edu</a> or <a href="https://thomasvillehistory.org">https://thomasvillehistory.org</a>

MACINTYRE & MACINTYRE, ZZ arrorners ar baw, Homasville Sa Jan 188 Hyran armie, So. Hyran m 2000-Bw. Baniel arm, & Herding, uns /2. met Tomig now, 239 18th J. St. Territor Tast, mi - mitten alty, bs, nov, us, bs, Kisson I - whow times -

### MACINTYRE & MACINTYRE,

## ATTORNEYS AT LAW,

as, m. - Ite, unow yr mong-by- Kayg monsols: I, te. asmall & Souton - Add, m, 19 mich 1864 - 18 - 73 maks 6/by, Las Connell Lass fazeron Och 31, 69. - H try mon, 59. anvittone to Das, Connect 15th -24 Dre: 1839 - D - 482 Ino a Hallman Drives Cones-154 12-000 39, - Dun 18,40, C.19.

Hallman

MACINTYRE & MACINTYRE,

APPORTON APPORTON

Thomasville Ba 1 188

The Thirty and I have Council

moses Sinten of Jas. Council

no. 122-238


1844 - Juny 107 - nov, 20, 44.

COFFICE OF

# MACINTYRE & MACINTYRE, ATTORNEYS AT LAW,

Thomasville Ba 188 Munfrien - Jas, Connew-Janing 49 - 10 Dra 49. 8454 minfort 123

18 Figh 53-



Braniel

1978.32.0144

4 +5: Al. Anni to JH Neyes, Ing 1/52 /2 18/56-4337 - 12-English of the County of the State of the St months of the following of the state of the muton wien to Jame La siter 63/12/7 64/4/11-Ngo, 452 nov. 2/83 - 194 X 69 you Cor Crowfrefterme 2240. 5. 4 8 3/3 Kux. 2ge 339. 551 th 1 Q

Costones TCG. Helsevani July 19 th 1872 - 5 45) Den- 1883 2,3,4-2 2, 5, 4 Dours Silo, Bottoms & Bottoms & Bottoms & Bre. 10/83, t ape 30/82 Bre, 10/83, 2, 3, or u d, David F. Lake that is Jan Boutows wight michael 2, 3, of 2 2449 S& Bollows & Wason nov.2/83 - 194 x 69 you Cer Crawfretteronne 5-43363-551 D / Q

Com, to 85. Anis - 50/7/1, 53/1/6 - 2: 169 ス・5. In when Hare I don't Haye - 56/7/20, 56/11/17 - 7.423 I 5 ITHOUGH TO me anick 1:0/7/9, 60/10-7-663- 2-5 me Smith to micked and Bis-60/142,66/412- K-2013, 7-5 Au Holik & 32 calo Salila Silat Viseb-30703-108-12 Z.

Au Holik & 32 calo Salila Silat Silat Signification of the Ball Z.

Au cone & Tweether Solphan W. W. Williams & 10- miles - 843/23, 86/3/27. (Same 1876) Cornelia + Quand Bird to Lowwins Stofe , Stofe V-201-27-19. 5+6 aw Bis & www. 86/7/2, 86/7/15-4-154 Has. H. & Jusin Lewis - 83/1/2, 83/1/6-8-349 - 30×103-85/10 Res. WMHammed to Susan Lewis, 84/14, 84/12/2, 7-410, 35/108-85/13. To Hotely to the bout -94/6/29, 45×100-507-18-9/1/28-CC-739. Williams W.W. to C. Pittman Efforty, not recorded 12 Il CPutine to Ino to Lucion 3/8/26 - not record to the Head to 44 fee

nort millou lodor To Samuel farita Executed Deabr. 17 1863. Recorde afel 21 "1864- Book K- Page 90. Sot no, 4 in aguar L, no. S. Samuel Lasseur by his To T. J. Bottoms Jone 1 Prosed affidovit of min & Brown host

Of De Stand was heard has been host

Thought was heard recorded for the colotron From 1870 - Polyon BK I

no. 6 - J. S. Bottoms by Shriff To S. & Boutoms

See afficient referred by the stand host

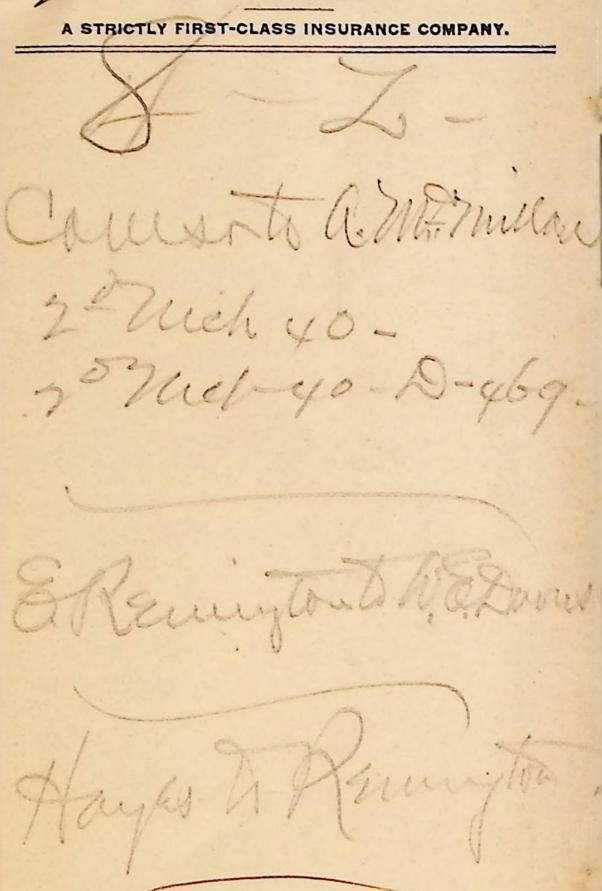
This seed likewish not married

and is lost non S. E. Bollows To J.L. Lineou Especies Jours 8 # 1883-Sot frost in Z. no. 8 J. I. Linton To Wadowie Executed June 26 th 1883. Recorded Sept. 1 . 7883, Book S. Page 540, Sot nort, sgn-Z, nog wasson's 30 Hw. Hofskins Executed nover, 2 1883. Russons nover, 5 1883 Book 8. Pge 339. Soudsdusenbrow CoperouRevords apl 1 1884 - Book A Page 1 Land described in coption No.11. M.R. Mick 30. C.F. Swith Executed Freby 39-1888. Recorded Mich 7 # 1888 Book X-Page 37. Hoef www.st in low described in coperan. no. 12, Mrs. Massey & J. Smith To-Recorded Soind described in caption-The foregoing is a complete abserves of title to the property therein described as shown by the neards of The Country - Facts within our Yewooledge corroborate hira, Bollows affidavit and we are satisfied it is correct, and that the title is clean and all right in forsuit owners -May nd 1888 - Hausell Therree Thomasoulle, Fa

66	
8	
	18
111 6	3
111 1	5
1 150	3
88	5
1	3
15	6
	31
	II
	10
, ,	11
T T	I
8	I
	ï
	I
6	
8	
9	
	:
	5
· · · · · · · · · · · · · · · · · · ·	

# NORTH BRITISH & MERCANTILE INSURANCE COMPANY,

OF LONDON AND EDINBURGH.



#### A STRICTLY FIRST-CLASS INSURANCE COMPANY.

ETENT Re BOOK 21- 9/2 501 148- Down no bcock given

5.500 , (19-0)

366 60 4 copt 10 a ful Live R Mad Sulvos & Mainx July 12/ 5 8 - Iny 13/4-8 JH. 417, 366mmal In Anophus Inn 6-62, duy 14.63 6 1/2 36le Just Mad - Street, Hay es 366,394,39v-367 July 16/62-Jany 16/63 all 3662 394 2 18 Coll 80 1200 A-1203678BACOC

Last Hay on to Inowhite. System 63- Jany 7/78

366-200 a and loh.

394 & 1310 Orslingen 1812 395 200h nlim & (w/2)/28a, 3 by 6, B6 Crx -Inowhite & Work take Annus 2007/74-Jug/8/58. Land some as last Janes - to W. L. Hudson. Langer 9/7 1 = Fais was " Husson to hung, Ingg wo Our myhohuh)

mary, Julga La Sons From Doch 5-184 - moh 14/84 nul, A. O.M. Const nov. 17. 84 Morg. Drygat Hoton Dois H. Inster LATH. #278 De 17-1857


miller Brady due dones 15-40 Juny 3/32 Die 3-2 366 139 4 Aug, Jones & Froi Cox Jan 93/5-1-369-aug dones Sun Cox Jung 23 J 3 - Jung 14/63 Sivi Cox Lyok Moddox #278 pre 17-1857 1. 28-1854

Fort 36y E. Bonetts Corek 17-Dre-57 Juny 14/63 July Makeriner Stely 8 48 100 a h Mabrouch & ABmits GX 

395 Irsse Jones - Bemel alm ~ 20-242 Inch 3, 1848 Burnel Orr. Ino neal July 27/48 3 Inch 3/463 Inomul aprivight mg/ 18/19 Jun 20/07 apurch - Kanowhito 27462

Wir. T. Cell C. Deman CO. A. Hudron Both Roomben A Mrs. Jungel to - W. J. D. Donester Trans David tooke

Blele Jirah Brang Mon 8, 30 34 J.B. Sawar May 5/47 39 4 Ino. Oliver nov. 8/17 391 Fisse Dones Drc. 18/21 6 13.15. 107.15



THOMASVILLE, GA., October 1st, 1885.

TO THE FRIENDS OF PUBLIC LIBRARIES:

Allow us to call your attention to the claims of the Thomasville Library Association, now about ten years old. It has worked its way up to the ownership of a handsome building erected especially for a public library. It is self-sustaining, but we are anxious to increase our reading matter, both in books and periodicals. We have already 2,500 volumes on our shelves.

In addition to the fact that we have a considerable local field to benefit, the institution is somewhat cosmopolitan, since our town has become so popular a winter resort for almost the whole country. Your contribution may be the means of giving pleasure to some friend wintering here. In furtherance of our desire to add to our books and periodicals we will hold a Fair, on or about Nov. 15, 1885, and we respectfully solicit any contributions, in money or merchandise, you may see fit to make. We hope the cause may commend itself to your favorable consideration. Your contribution may be sent to Thomasville. Library Association, care of the endorser of this letter.

Very respectfully yours,

BOARD OF DIRECTORS

THOMASVILLE LIBRARY ASSOCIATION.

OWNAHI ble Pa. 1978.32.0150 3,0

### WESTCHESTER FIRE INSURANCE CO.

66 WALL STREET, NEW YORK.

#### 59th ANNUAL STATEMENT, JANUARY 1st, 1896.

CAPITAL.	STOCK-Paid in,	\$300,000.00
CALILAD	STOCK-I will the	4000,000.00

Par Value.	ASSETS.			Market Value.
	Real Estate,	-	-	\$207,000.00
	Bonds and Mortgages, -	-	-	474,100.00
\$100,000.00	United States 4 per cent., 1907,			110,000.00
40,000.00	Albany & Susquehanna,	R. R.	Stock,	68,000.00
60,000.00	N. Y. & Harlem,	**	**	156,000.00
50,000.00	Rensselaer & Saratoga,	**	**	90,000.00
80,000.00	N. Y., Lackawanna & Western,	**	44	94,000.00
50,000.00	Long Island,	44	"	42,000.00
50,000.00	N. Y. Central,	**	**	49,000.00
50,000.00	Rome, Watertown & Ogdensburg	,	**	59,000.00
20,000.00	Manhattan Elevated,	**	**	20,500.00
50,000.00	Consolidated Gas Co.,		44	74,000.00
50,000.00	Delaware & Hudson Canal Co.,		**	62,000.00
20,000.00	Western Union Telegraph Co.,			17,000.00
16,000.00	Richmond City, Va.		Bonds,	16,000.00
20,000.00	Western Union Telegraph,		11	21,500.00
20,000.00	Chicago, Burlington & Quincy,	R. R	. Bonds,	17,500.00
40,000,00	Erie 2nd Consolidated,	**	**	27,000.00
40,000.00	St. Joseph & Grand Island,	**	**	22,000.00
20,000.00	Atchison, Topeka & Santa Fe,	**	**	14,400.00
20,000.00	Chesapeake & Ohio,		**	21,200.00
20,000.00	Ontario and Western, 5s,	**	**	21,800.00
20,000.00	Gross Premiums in course of Co	llectio	n.	231,744.59
	Cash in Banks,	-		112,226.80
	Interest due and accrued, -		-	4,473.23

TOTAL ASSETS,

\$2,032,444.62

#### LIABILITIES.

Unearned Premiums,	-	-	\$1,102,311.48
Unpaid Losses,			- 107,692.17
Commissions and other Claims,	-	-	48,260.23

				Tota	al Li	abil	itie	s,		1,258,263.88
Net Surplus as Capital Stock,	regards	Po	olicy-	hold	lers,		-	-		\$774,180.74 300,000.00
Net Surplus as	regards	St	ock-l	olde	ers,		-	-	-	\$474,180.74

Assets, 1	Increase,	1895,	-		-		-		-		-	\$69.552,70
Liabilities, 1	Decrease,	66		-		-		-		-		36,247.49
Net Surplus, 1	increase,	"	-		-		-		-		-	105,800.19
Dividends Pai	d,	"		-		-		-		-		30,000.00
Net Profits,		"	-		4		-		-	*	-	135,800.19

This Company has been in continuous and successful operation for more than a HALF CENTURY.

GEORGE R. CRAWFORD, President.

JOHN Q. UNDERHILL, Vice-Pres't & Sec'y.

JOHN H. KELLY, Ass't Sec'y.

18710 my I down 201965 2019658 8-19-3 137 Cla 183 Orando

## NORTHERN

ASSURANCE COMPANY,

[OF LONDON.]

NEW YORK



EPARTMENT.

264-17 Agency.
189

Frison & alex R. Raciston ang 28/17 - Lang, Pars 8 #-288

Oly R-Relston - So, Shamboon Dis 24/64 - april 19/1-380.

### State of Georgia,

#### Somptroller-General's Office,

Htlanta,	189.6

#### DEAR SIR:

Your Occupation tax for the present year is due. For local agents it is Ten Dollars for each county in which an agent, or firm, solicits or Fifty Dollars for entire State.

The law requires me to collect this tax before I issue a commission to an agent.

Yours respectfully,

WM. A. WRIGHT,

Insurance Commissioner.

4w Frank ne, Forus Enchargy, 33 to Ec. 13/94-20,266. Walls Moh 18/93 00/ a. 8 mallieto aug 18/93 2001/93.00 304

300.

251 asz 20032

200-107 in sais 14th Dist of Thomas a Ga, describes of follows: Commencing at the southwest comes south original line of said lot of behaving to the ,61a Boston + Monticella public reso; then as rente 120 west along sais fablic 12005 13,5 chains to a state; have west 43,9 chain, to the west original line of Soid lot; thence south slong soid west original line 13.33 chains to the point of beginning. 163 acres in lot 20-108 in 14th Dist of Thouse The 108 described as follows: Summening at the northwest corner of said lot + running there south along the west exigual line 39 chains to a state; There east 250 South 19 chairs to the Minticach & 500 Gut man public rood; thence continuing last 250 South 42 chains to a stakeon the south original lien of said lot; thence lest along said south original live 12 chains to a stake, there a north western course along an old line ditch road; Thence north 450 West 25 chains to a stake. thence north 27° East 15,5 chauses to a stake in the north original live; there want along to d north original line 10.16 drains to fourt of beginning 124 254 acres in lot of land 20. 124 m 14 Dot TG & sescrited west corpollows , Communing at the north west corner of said but a runging there touth along the wast original live of said hat 50 chains to a state in Lawton Kill Great, thence a general course southeast along the stope of said Lawton Hill Oreel swamp 20,3 chains to the houticeses of findman forbie noss; there a general course to the easterly along sais neverticello + quitman public road 22 chains to a benton partie paid road; there continuing a general course some continuing

EGHORY ABSTRACT,
SOLD BY
SO. D. BARNARD STA. CO.,
ST. LOUIS.

along said Montecello in Gent man public, road 51 chains to the junction of said Montricelo & Guit wan public was 51 chains to the junction of said Monticello + quit man public now 51 chains to the junction of said Monticellor feil man 124 public road lenth the Boston of Moneticalco public road, thence north 12° west 9,27 chains to the north original line of said lot; There west along said north original line 46 chains to the point of beginning also 58 acres in the north east corner of lot plans 125 76 125 in 14th Disty Theo Co. Ga., descrives as follows: 584 Commencing at the northeast corner of said lot & running west along said north original him 16.7 chains to a stake just east of the run of Lawton Will Creek; theree south 33 chains to a stake; thence south 80° Elect 17 charies to the East original line; Thereworth along said East original line 36 chaues to the point of beginning

140 acres on east side of lit 210.63 in the 14th. dist of Thoses Ga, said tract lying south of the Tallaharree public mas, & deverilas as follows: Commencing at the south east corner of said lot and 63 running thence north along the east or igual live 58 chains to the Tallahasses Jublic Hond; though a general course southwest along said Tallabasse futilio road 28 chains to a state; thence south 53 cheins to a stake on the south original line; Thousand east along the south original line 25 chains to the point of be givering 3 40. 5 acres in let 20, 76 in 14 Dist of lot 76 in 14th Dist of This Co. Ta. Rescribed as follows! Commencing at the southeast corner of said lot & receiving north along the sast original live 51 chains to a state. thence west 25 chains to a stake; there exorth to chaces to a stake on the north original live; theyer West 30 charms to a stake; There south 71 chairs across said lot to a state on the south original live; thence east along the south original line 55 chains to the foint of Orguning. 156 acres of land in the northeast justion of let of beed 20. 107 in said let Dist of Thomas & Gar, described an follows: Commencing at the northeast corner of said for v 156a nevering wast clong the north original live & said let 43 chains to a stake, tence south 36 chains to a state, Theree east 40 chains to a stake, then ex east 25 segrees douth 5 chaires to a state on the said original line of said lot; there worth along the east wighted live 39 Chauce to point of begunning -

LEGHORN ABSTRACT, SOLD BY GEO. D. BARNARD STA. CO., ST. LOUIS.

1978.32.0155